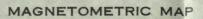
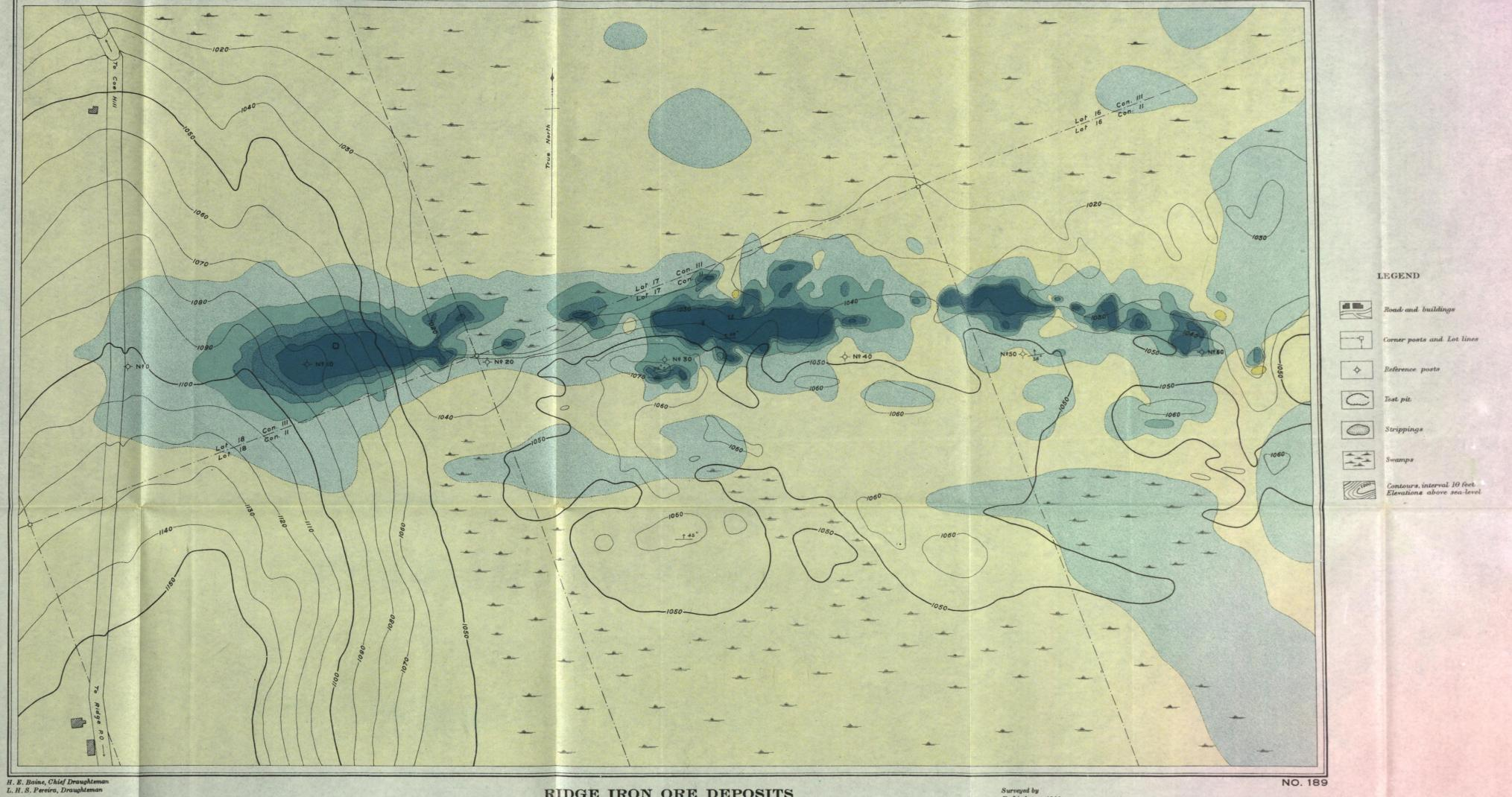
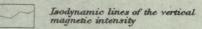
Canada

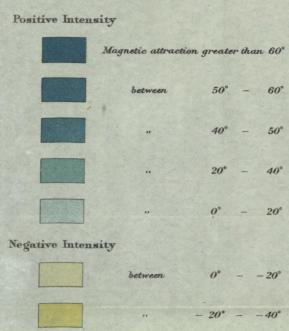
HON. ROBERT ROGERS, MINISTER; A.P. LOW, LL.D., DEPUTY MINISTER EUGENE HAANEL, PH.D., DIRECTOR





LEGEND





Constant of Instrument = 1.0 H Magnetic declination about 10° West

RIDGE IRON ORE DEPOSITS LOTS 17 AND 18, CON. III, AND LOTS 16 AND 17, CON. II TOWNSHIP OF WOLLASTON HASTINGS COUNTY ONTARIO Scale ==== = 200' to 1 Inch 100 200 300 100

DEPARTMENT OF MINES MINES BRANCH

Surveyed by E. Lindeman 1911 Assisted by O. G. Gallaher